The Steady State Economy Conference

Working Towards an Alternative to Economic Growth Saturday, 19 June 2010 – Leeds, UK

Travel Directions

To/From: Leeds City Centre and the Leeds-Bradford International Airport

By Bus:

Metro Service Number (Bus Route): 757

Every **30 Minutes** To/From Leeds (Mon-Fri **Daytime**)
Every **60 minutes** To/From Leeds (Mon-Fri **Evenings, Sat & Sun**)

Metro provides a direct bus service to/from Leeds, serving Leeds bus and train stations, Kirkstall, Horsforth, Rawdon, Pool and Otley. Click hereforth/metable.

By Taxi:

Arrow Private Hire taxis are available at airport by pre-booking at the office located in the International Arrivals area, or <u>online</u>.

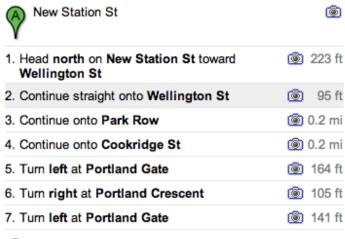
Arrow Private Hire: +44 (0) 113 258 5888

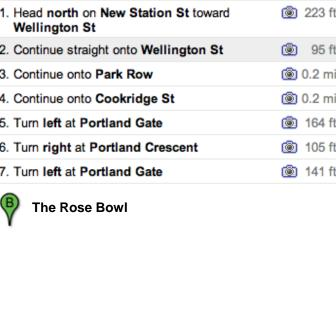
Up to 6 seats are available along with wheelchair accessible vehicles. Cash, credit or debit cards are accepted forms of payment. The on-site booking office is open 24 hours a day, 7 days a week, 365 days a year.

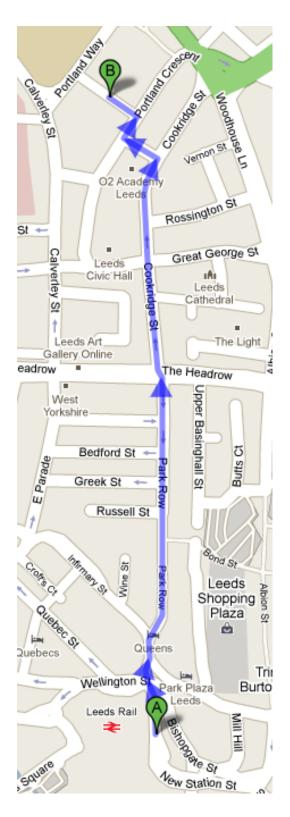
To/From: Leeds City Centre and The Rose Bowl (Conference Venue)

From Rail Station on Foot:

The fastest way to get to the conference venue from the Rail Station is on foot.







From Rail Station by Bus:

The Free City Bus (FCB) can be taken to/from main destinations in the city centre. The service runs every few minutes from 6.30am to 7.30pm, Monday to Saturday. It costs you nothing to travel on any FCB.

The bus can be caught directly outside the Rail Station. Disembark at Leeds Metropolitan University. This is <u>shown on the route map</u> as stop #10. The Rose Bowl is located directly across the street (Portland Way).

From Bus Station by Bus:

The Free City Bus (FCB) can be taken to/from main destinations in the city centre. The service runs every few minutes from 6.30am to 7.30pm, Monday to Saturday. It costs you nothing to travel on any FCB.

The bus can be caught directly at the Bus Station. Disembark at Leeds Metropolitan University. This is <u>shown on the route map</u> as stop #10. The Rose Bowl is located directly across the street (Portland Way).